# Introduction to Monuments and Markers in Cambridge

Charles Sullivan
Cambridge Historical Commission
April 14, 2021

Monument: something set up to keep alive the memory of a person or event, [such] as a tablet, statue, pillar, building, etc.

Marker: a memorial tablet or gravestone


Webster's New World Dictionary of the American Language

## Key Events in Cambridge history (abridged):

1630	Founded as the capital of Massachusetts Bay Colony	
1636	Chosen as the site of the Colony's first institution of higher learning	
1775	Muster point for American militias opposing the British during the Siege of Boston George Washington takes command on Cambridge Common, founding the U.S. Army	
1861	First militia company raised in defense of the Union	
1876	U.S. Centennial	
1976	U.S. Bicentennial	

#### Initiatives to Commemorate Historic Events

- I. The American Revolution and the Washington Elm Tradition (1847-1976)
- II. Civil War, Spanish-American War, World Wars I and II, Korea, Vietnam (1865-)
- III. The Centennial of the Revolution and American National Identity (1876-1930)
- IV. The Bicentennial of the American Revolution (1976-1983)
- V. People, Places, Events and Objects Over Time




Ballou's Pictorial, July 7, 1855

Washington takes command of the American Army on Cambridge Common, July 4, 1775



Gleason's Pictorial Drawing Room Companion July 16, 1853

The Washington Elm, at Cambridge, Massachusetts




Private citizen fences tree, 1847; City installs first tombstone marker, 1861



The Washington Elm was documented by countless photographers, and wood from it was used to make many commemorative artifacts. This realistic book was made at the direction of the city council by Cambridgeport craftsman Henry A. Scranton for exhibit at the Centennial Exposition in Philadelphia in 1875.

Houghton Library, Harvard University, MS Am 2832




The Washington Elm, ca. 1895



Leslie Jones photo Boston Public Library



Washington Elm Commemorated

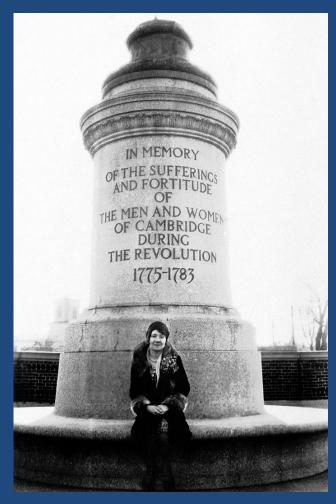







George Washington Memorial Gate Erected by the Daughters of the Revolution, 1905





Memorial Flagstaff
Erected by the Daughters of the
<u>American</u> Revolution, 1913





Frank Boland's Memorial to Washington, 1950; demolished, 2010



Cambridge Common monument area, with the Washington Elm, British cannon, Washington Memorial, and Prince Hall monument, as redesigned in 2010



Gen. Casimir Pulaski Monument, 1986



Gen. Thaddeus Kosciuszko Monument, 1975




#### Initiatives to Commemorate Historic Events:

# The Civil War (1861-65)



Cambridge Civil War monument, Cyrus & Darius Cobb, sculptors Erected on Cambridge Common, 1869-1870

#### The Civil War (1861-65)






Augustus St. Gauden's Standing Lincoln (1887), added 1937

Granite monument 55' high surmounted by a statue of Lt. Samuel Chamberlain, bearing bronze plaques listing Cambridge's 328 Civil War casualties.

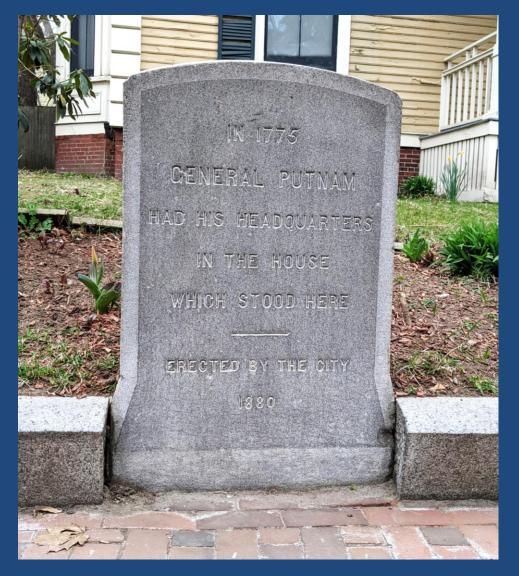
#### Initiatives to Commemorate Historic Events:

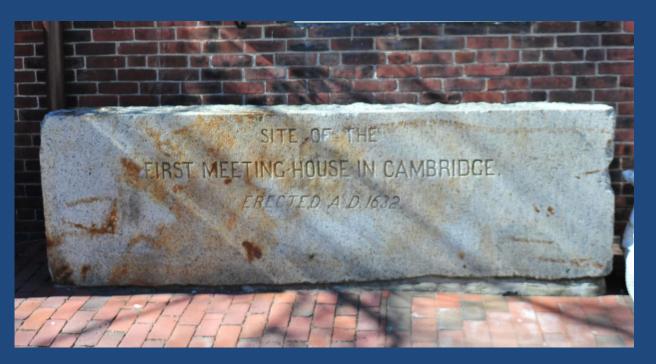
# The Centennial and American National Identity (1876-1930)





Cambridge's Revolutionary Memorial to its casualties on April 19, 1775 Erected in the Old Burying Ground, 1870





45 Dunster Street

15 Inman Street

Six granite tablets installed to commemorate the 250<sup>th</sup> anniversary of settlement, 1880



62 J.F. Kennedy Street



Harvard Square


Ten additional granite tablets installed to commemorate the 50<sup>th</sup> anniversary of incorporation as a city, 1897



Corrected marker, installed on Cambridge Common in 1976

Location	Date	Commemoration	Notes
Cambridge Common	1861	Washington Elm	Originally at Garden and Mason Streets
Mass. Ave. near Rindge Ave.	1880	Casualties of British troops, April 19, 1775	
Dunster Street at Mt. Auburn	1880	First Meetinghouse	Lost, 1929; recovered and reinstalled, 2013
Holyoke Street near Mass. Ave.	1880	First Schoolhouse	Replaced by sidewalk tablet ca. 1960
Inman Street near Bp. Allen	1880	General Putnam's Headquarters	
Dunster Street at South Street	1880	House of Thomas Dudley	
Fourth Street near Otis	1880	Site of Fort Putnam	
Plympton Street	1897	Apthorp House	
Cambridge Common	1897	Cannon from Ft. Ticonderoga	Replaced 1976 with correct information
0 Garden Street	1897	Christ Church	
Harvard Square	1897	Fourth Meetinghouse	
Mass. Ave. near Littauer Hall	1897	HQ of Gen. Ward and birthplace of O.W. Holmes	
JFK Street near South Street	1897	John Hicks house	
Second Street at Otis Street	1897	Landing of British troops, April 18, 1775	
Mass. Ave. near Littauer Hall	1897	Muster point for Battle of Bunker Hill	
33 Elmwood Avenue	1897	Oliver-Gerry-Lowell house	
Putnam Ave. at Green St	1897	Revolutionary Fort	
Cambridge Common	1976	Cannon from Fort Independence	Replaced inaccurate 1897 tablet


Commemorative Tablets and Index Stones Installed by the City, 1861-1897



John Bridge (1578-1665) settled in Cambridge in 1632 and was a Selectman, Deacon, and Representative to the General Court

Gift of Samuel Bridge (1809-93), 6th-generation descendant, who also commissioned the John Harvard statue in Harvard Yard

John Bridge
Thomas and Samuel Gould, sculptors, 1882



Charles Sumner (1811-1874), anti-slavery leader and U.S. Senator (1851-1874)

Presented to the city by Prof. Edward Cummings on behalf of anonymous donors


Charles Sumner
Anne Whitney, sculptor, 1900



Henry Wadsworth Longfellow (1807-1882), poet and author. The relief depicts poetic characters Myles Standish, Sandalphon, the Village Blacksmith, the Spanish Student, Evangeline, and Hiawatha

Commissioned by the Longfellow Memorial Association, which had transferred Longfellow Park to the city in 1910

Longfellow Memorial Daniel Chester French, sculptor, and Henry Bacon, architect, 1912



Four markers installed in 1930, now maintained by MassDOT

# World War I (1917-1918)



The Supreme Sacrifice Karl Skoog, sculptor

Erected in Cambridge Cemetery, 1922

# The Spanish-American War (1898)



The Hiker, Arsenal Square
Theo Alice Ruggles Kitson, sculptor

Commemorates veterans of the Spanish-American War (1898-1902)

Erected 1948



War Memorial Recreation Center Richard Shaw and Anderson & Beckwith, architects, 1952







## World War II (1941-1945), Korea (1950-1953), Vietnam (1965-1973)




Dedication of Tubman Marker, Nov. 28, 1948

## World War II (1941-1945), Korea (1950-1953), Vietnam (1965-1973)



Norman M. Tubman Marker, River and Pleasant Streets




Sgt. Thomas J. Williams Marker Mass. Ave. at Harvard Street

## Miscellaneous Municipal Markers



Councillor Michael A. Sullivan Marker, Massachusetts Avenue at Putnam Avenue, 1949







Commemoration of William Dawes's Ride, April 19-20, 1775


#### **History Stations**



Harvard Square History Station: eight panels installed 1976 and 1990







#### **Cambridge History Stations**

Location	Subject Matter	Neighborhood
35 Pearl St. (Central Square library)	Central Square/Cambridgeport	Cambridgeport
208 Cambridge St. (Registry of Deeds)	East Cambridge	East Cambridge
Dawes Island (Mass. Ave. and Garden St.)	Harvard Square/Old Cambridge	Old Cambridge
1853 Massachusetts Ave. (MBTA plaza)	Porter Square/North Cambridge	North Cambridge
Sacramento Field	Sacramento Field, Agassiz Neighborhood	Mid Cambridge
Winthrop Square (adjacent to 100 Mt. Auburn St.)	Founding of Newtowne, 1630	Old Cambridge
Fort Washington	Fort Washington/Revolutionary War	Cambridgeport

#### Blue Markers



Approximately 100 markers fabricated; not all are currently installed

#### Blue Markers



Louis and Elizabeth Cabot Cary Agassiz Quincy Street, corner of Broadway



Cato Stedman and Neptune Frost Old Burying Ground, Harvard Square

## Blue Markers in East Cambridge

Marker Location	Marker Title	Neighborhood	
155 Gore St	J. P. Squire Company	East Cambridge	
96 Thorndike St	James D. Green House	East Cambridge	
25 Third St	Lechmere Point Corporation Houses	East Cambridge	
221 O'Brien Hwy	Meigs' Experimental Railway	East Cambridge	
90 Third St	Middlesex County Courthouse	East Cambridge	
165 O'Brien Hwy	New England Glass Company	East Cambridge	
99 Third St	Oldest Church in East Cambridge	East Cambridge	
83 Third St	Quality Row	East Cambridge	
208 Cambridge St	Registry of Deeds	East Cambridge	
277 Cambridge St	Saint John's Literary Institute	East Cambridge	
67 Spring St	Thomas Graves House	East Cambridge	

## Blue Markers in Cambridgeport

Marker Location	Marker Title	Neighborhood
750 Massachusetts Ave	Cambridge Athenaeum	Cambridgeport
795 Massachusetts Ave	Cambridge City Hall	Cambridgeport
888 Memorial Dr	Cambridge Women's Center	Cambridgeport
708 Main St	Davenport Car Manufactory	Cambridgeport
760 Massachusetts Ave	First Business Telephone	Cambridgeport
636 Massachusetts Ave	First Cambridge Newspaper	Cambridgeport
889 Memorial Dr	Fort #1	Cambridgeport
254 Western Ave	Harry Ellis Dickson	Cambridgeport
22 Putnam Ave	Hiram Sands House	Cambridgeport
585-587 Putnam Ave	Howard Industrial School	Cambridgeport
109 Hampshire St	James B. Barnes House	Cambridgeport
410 Massachusetts Ave	Kennedy Steam Bakery	Cambridgeport
71 Cherry St	Margaret Fuller House	Cambridgeport
162 Broadway	Mason & Hamlin Company	Cambridgeport
101 Pearl St	Soap Workers Cottages	Cambridgeport
172-174 Auburn St	Washington Allston	Cambridgeport
21 Magazine St	Washington Allston's Studio	Cambridgeport
283-285 Broadway	William Lloyd Garrison	Cambridgeport

See list on web page for marker texts

# Blue Markers in Mid Cambridge and North Cambridge

Marker Location	Marker Title	Neighborhood	
449 Broadway	Cambridge Public Library	Mid-Cambridge	
344 Harvard Street	Frederick Hastings Rindge	Mid-Cambridge	
2 Hancock Pl	Opposition House	Mid-Cambridge	
393 Broadway	Revolutionary Earthworks	Mid-Cambridge	
7 Dana St	Sarah Colburn House	Mid-Cambridge	
181-183 Sherman St	Abraham Watson house	North Cambridge	
151 Rindge Ave	Barry's Corner	North Cambridge	
1991 Massachusetts Ave	Davenport Tavern	North Cambridge	
2067-2089 Massachusetts Ave	Henderson Carriage Repository	North Cambridge	
146 Rindge Ave	Kidder-Sargent House	North Cambridge	
1976 Massachusetts Ave	Porter's Cattle Market Hotel	North Cambridge	
650 Concord Ave	Tudor Ice Company	North Cambridge	

## Blue Markers in Old Cambridge

Marker Location	Marker Title	Neighborhood	
17 Brown St	Aaron Hill House	Old Cambridge	
165 Brattle St	Bartlett House	Old Cambridge	
9-15 J. F. Kennedy St	Blue Anchor Tavern	Old Cambridge	
42 Brattle St	Brattle House	Old Cambridge	
70 Dunster St	Captain John Bonner	Old Cambridge	
21 Linnaean St	Cooper-Frost-Austin House	Old Cambridge	
54 Brattle St	Dexter Pratt House	Old Cambridge	
104 Irving St	e.e. cummings	Old Cambridge	
33 Elmwood Ave	Elmwood	Old Cambridge	
250 Fresh Pond Pkwy	First Business Telephone	Old Cambridge	
11 Garden St	First Church, Congregational	Old Cambridge	
104 Mount Auburn St	First Middlesex County Jail	Old Cambridge	
88 Garden St	Harvard Botanic Gardens House	Old Cambridge	
Cambridge St near Littauer Hall	Harvard Branch Railroad	Old Cambridge	
167 Brattle St	Henry Van Brunt	Old Cambridge	
94 Brattle St	Henry Vassal House	Old Cambridge	
159 Brattle St	Hooper-Lee-Nichols House	Old Cambridge	

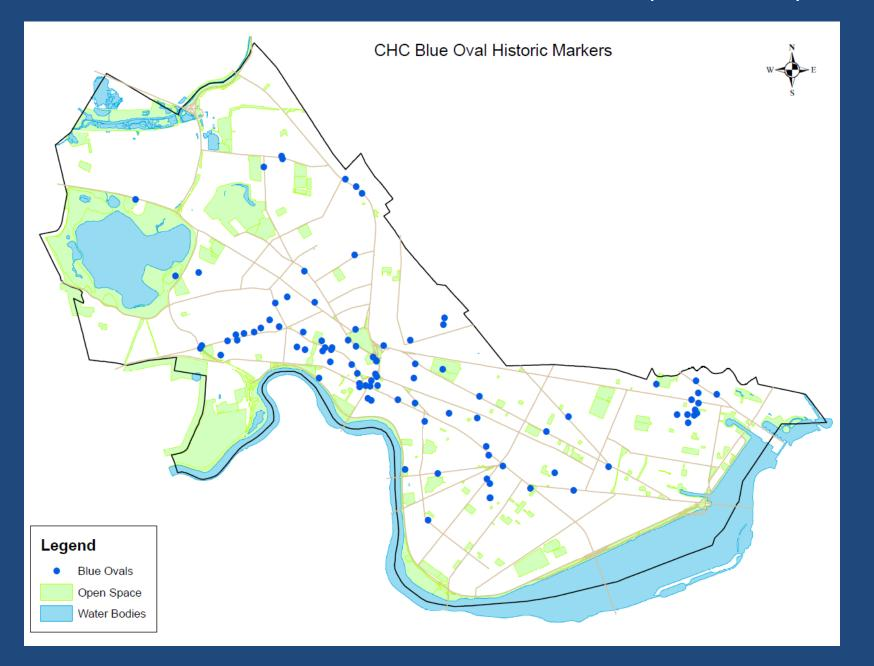
See list on web page for marker texts

# Blue Markers in Old Cambridge

12 Hawthorne St	Isaac Greenwood	Old Cambridge	
20 Quincy St	James Family	Old Cambridge	
24-26 Dunster St	Judge Samuel Danforth	Old Cambridge	
74 Sparks St	Justin Winsor	Old Cambridge	
6 Appleton St	Lois Lilley Howe	Old Cambridge	
36 Quincy St	Louis and Elizabeth Agassiz	Old Cambridge	
Dunster St, near South St	Manning's Wharf	Old Cambridge	
Winthrop Square Park	Marketplace	Old Cambridge	
10 Arrow St	Melusina Fay Peirce	Old Cambridge	
8 Willard St	Munroe House	Old Cambridge	
Massachusetts Ave at Garden St	Old Burial Ground	Old Cambridge	
1400 Massachusetts Ave	Old Courthouse	Old Cambridge	
Massachusetts Ave at Garden St	Old Milestone	Old Cambridge	
104 Winthrop St	Old Stone Wall	Old Cambridge	
99 Brattle St	Oliver Hastings House	Old Cambridge	
93 Mount Auburn St	Professor John Winthrop	Old Cambridge	
Massachusetts Ave at Garden St	Black Revolutionary Soldiers	Old Cambridge	
35 Brewster St	Robert Frost	Old Cambridge	

## Blue Markers in Old Cambridge

175 Brattle St	Ruggles-Fayerweather House	Old Cambridge	
1380 Massachusetts Ave	Simon & Anne Bradstreet	Old Cambridge	
17 South St	Stedman House	Old Cambridge	
90 Brattle St	Stoughton House	Old Cambridge	
16 Ash St	T.S. Eliot	Old Cambridge	
29 Buckingham St	Thomas Wentworth Higginson	Old Cambridge	
Brattle Street (3 markers)	Tory Row	Old Cambridge	
21 Kirkland St	Treadwell-Sparks House	Old Cambridge	
7 Waterhouse St	Waterhouse House	Old Cambridge	
145 Brattle St	William Brewster	Old Cambridge	
37 Concord Ave	William Dean Howells	Old Cambridge	
174 Brattle St	William Eustis Russsell	Old Cambridge	
95 Irving St	William James	Old Cambridge	
Ash St at Memorial Dr	Windmill Hill	Old Cambridge	
8 Garden St	Winslow Homer	Old Cambridge	
121 Brattle St	Worcester House	Old Cambridge	
219 Brattle St	Wyeth-Eliot House	Old Cambridge	



Other city marker programs: African American Trail (CHC)

North Cambridge markers (CHC)

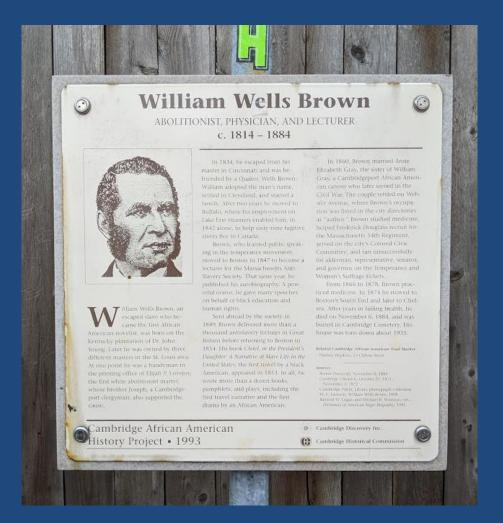
**Street Corner Dedications (City Council)** 

Veterans' Squares

Private Markers on City Property

Folk Art

African American Trail Markers(CHC)



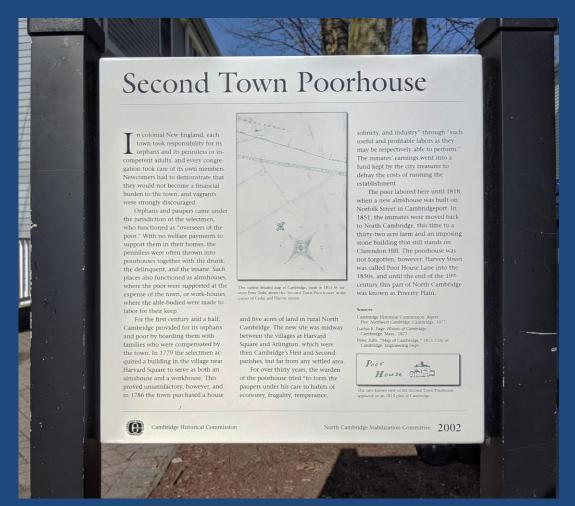



Twenty markers for prominent African Americans installed in 1993
Ten more markers in preparation; deteriorated existing markers to be replaced

### African American Trail Markers(CHC)

Marker Location	Marker Title	Neighborhood
85 Oxford St	Maria L. Baldwin	Mid-Cambridge
55 Essex St	Charlotte Hawkins Brown	Cambridgeport
1 Lilac Ct	William Wells Brown	Cambridgeport
2 Florence Pl	Lewis and Milton Clarke	Cambridgeport
20 Flagg St	W.E.B. Du Bois	Cambridgeport
49 Lincoln St	John J. Fatal	Cambridgeport
1430 Massachusetts Ave	Richard T. Greener	Old Cambridge
53 Clifton St	Pauline Hopkins	North Cambridge
17 Story St	Harriet Jacobs	Old Cambridge
44 Webster Ave	Lunsford Lane	Cambridgeport
226 Upland Rd	William H. Lewis	North Cambridge
137 Allston St	Bishop George A. McGuire	Cambridgeport
265 Prospect St	Clement G. Morgan	Mid-Cambridge
30 Parker St	Emery T. Morris	Old Cambridge
10 Pleasant St	Patrick H. Raymond	Cambridgeport
28 Union St	Alberta V. Scott	Cambridgeport
79 Norfolk St	Joshua Bowen Smith	Cambridgeport
117 Dudley St	Rev. P. Thomas Stanford	North Cambridge
40 Magee St	Franklin H. Wright	Cambridgeport

North Cambridge markers (CHC)

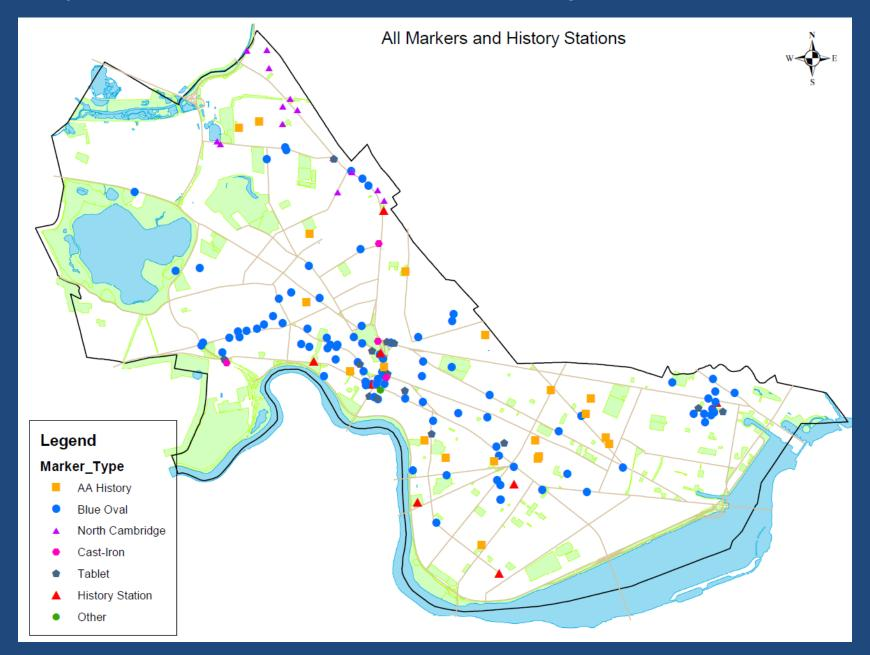




Fourteen markers installed in 2002 with the support of the North Cambridge Stabilization Committee


## North Cambridge markers (CHC)

Marker Location	Marker Title	Neighborhood
364 Rindge Ave	Brick Manufacturing	North Cambridge
52 Walden St	Cambridge Cattle Market	North Cambridge
45 Matignon Ave	Cambridge Poor Farm	North Cambridge
3 Cameron Ave	Camp Cameron	North Cambridge
2067 Massachusetts Ave	Carriage Making	North Cambridge
20 Alewife Brook Pkwy	<u>Fish Weir</u>	North Cambridge
365 Rindge Ave	Jerry's Pit	North Cambridge
5 Davenport St	Newtowne Club	North Cambridge
1879 Massachusetts Ave	Rand Estate	North Cambridge
9 Cedar St	Second Town Poorhouse	North Cambridge
2369 Massachusetts Ave	Streetcar Barns	North Cambridge
25 Churchill Ave	Tannery Brook	North Cambridge
35 Cedar St	Trotting Park	North Cambridge
2170 Massachusetts Ave	Watson's Corner	North Cambridge



Street Corner Dedications, 2000-2021






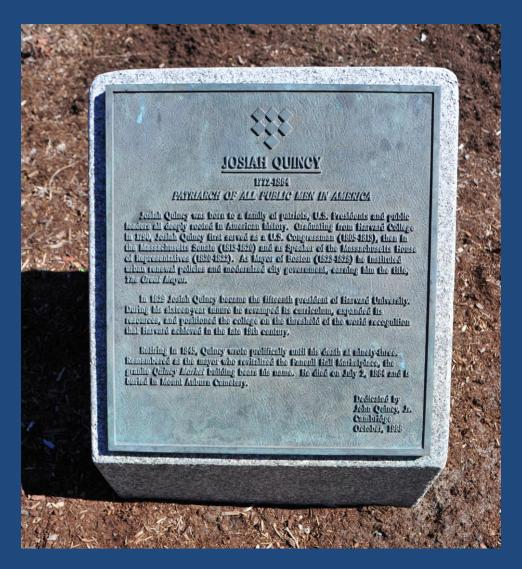


Approximately 520 signs and named benches throughout the city installed by City Council Order; see list on web page









**Quincy Square** 







# Folk Art



Henry F. Gilbert Marker, 16 Trowbridge Street, c. 1980

# Appendices

Name	Location	Date	Artist	Description	Commemoration	Notes
Soldiers Mon- ument	Cambridge Common	1870, 1937	Cyrus & Darius Cobb, T.W. Sil- loway, Augustus St. Gaudens	55' high granite monument surmounted by statue of a rifleman, Lt. Samuel Cham- berlain, bearing bronze plaques listing Cambridge's 328 Civil War casualties.	Four plaques bearing the Gettysburg Address and various military orders added 1927. A copy of St. Gauden's Standing Lincoln (1887) added 1937.	City-funded
Fort Inde- pendence Cannon	Cambridge Common	1875	None	Three British Army cannon abandoned after the Siege of Boston	Installed to commemorate the cen- tennial of the Revolution	Formerly stored at the Mass. Arsenal, Garden Street
John Bridge	Cambridge Common	1882	Thomas and Sam- uel Gould	Standing bronze statue of a man in Puritan dress on a granite base	John Bridge (1578-1665) settled in Cambridge in 1632 and was Select- man, Deacon, and Representative to the General Court	Gift of Samuel Bridge (1809-93), 6th-gener- ation descendant, who also commis- sioned the John Har- vard statue in Harvard Yard
Charles Sumner	Mass. Ave. at Church St.	1900	Anne Whitney	Seated bronze statue on a Nova Scotia sandstone base	Charles Sumner (1811-1874), anti- slavery leader and U.S. Senator (1851-1874)	Anonymous donors represented by Prof. Edward Cummings
Longfellow Memorial	Longfellow Park	1912	Daniel Chester French, Henry Ba- con	Fiberglass reproduction portrait bust on a plinth, backed by a bas-relief panel of Tennessee marble	Henry Wadsworth Longfellow (1807- 1882), poet and author. The relief depicts poetic characters Myles Standish, Sandalphon, the Village Blacksmith, the Spanish Student, Evangeline, and Hiawatha	Commissioned by the Longfellow Memorial Association, which transferred Longfel- low Park to the city in 1910
The Supreme Sacrifice	Cambridge Cemetery	1922	Karl Skoog	Bronze relief of a dying sol- dier supported by an angel	Commemorates casualties of World War I	City-funded
The Hiker	Arsenal Square	1947	Theo Alice Ruggles Kitson	Standing bronze statue of a soldier on a granite base with a bronze plaque	Commemorates veterans of the Spanish-American War (1898-1902)	City-funded
Irish Famine Memorial	Cambridge Common	1997	Maurice Harron	Two bronze figures holding children standing on a granite base	Commemorates the Irish Famine (1945-1852) and the consequent em- igration	Privately-funded
Prince Hall Monument	Cambridge Common	2010	Ted Clausen	Five black granite panels	Commemorates Prince Hall (1738- 1807), founder of the first lodge of African-American Masons	



Blue Bicentennial Marker Texts Cambridge Historical Commission October 1995

1. Aaron Hill House, 17 Brown St.

#### AARON HILL HOUSE

HOME OF AARON HILL, FIRST CHURCH DEACON AND PROMINENT SELECTMAN MOVED FROM BRATTLE STREET IN 1867 1754

2. Abraham Watson House, 181-183 Sherman St.

#### ABRAHAM WATSON HOUSE


HOME OF ABRAHAM WATSON OF THE COMMITTEE OF CORRESPONDENCE AND PROVINCIAL CONGRESS MOVED FROM MASSACHUSETTS AVE 1847 1751

3. Barry's Corner, Rindge Ave. & Rice St.

#### BARRY'S CORNER

SITE OF THE CLUB ORGANIZED BY JACK BARRY
WHOSE MEMBER TIP O'NEILL REPRESENTED
NORTH CAMBRIDGE IN THE LEGISLATURE
AND THE US CONGRESS
FROM 1937 TO 1986

Blue Marker Texts (not all makers are currently installed)



African American Trail Marker Texts

Second Town Poorhouse

North Cambridge Marker Texts

LACTALANAE	FIDCT NAME	DDIMA BY LOCATION	CDOCC CTDEFT	NAME ON SIGN	DATE INICTALLED
LAST NAME	FIRST NAME	PRIMARY LOCATION	CROSS STREET	NAME ON SIGN	DATE INSTALLED
CLICK HERE TO SORT BY ▼	CLICK HERE TO SORT BY:	CLICK HERE TO SORT BY	CLICK HERE TO SORT BY	CLICK HERE TO SORT BY	CLICK HERE TO SORT BY
				WOLF ABDIAS & STANLEY	
ABDIAS & ESDRAS JULES	WOLF & STANLEY	COLUMBIA ST	MAIN ST	ESDRAS JULES SQ	
ABELSON	OLIVIA I.	IRVING ST	ASHTON PL.	OLIVIA I. ABELSON SQUARE	10/16/2004
ADKINS	AL	WESTERN AVE	DODGE ST	AL ADKINS SQ	10/5/97
ANDERSON	LEROY	CRAWFORD ST	CHATHAM ST	LEROY ANDERSON SQ	5/31/2003
				MAESTRO CHARLES	
				ANSBACHER, Founder &	
				Conductor of the Boston	
ANSBACHER	CHARLES	VASSAL LANE	FRESH POND PKWY	Landmarks Orchestra	5/20/2010
				REGINA ANTOINE TOT LOT	
ANTOINE	REGINA	DANEHY PARK TOT LOT		April 30, 1997-August 6, 2005	9/30/2006
				DENNIS J ARRUDA	
				SQ/PROPRIETOR OF VIDEO	
ARRUDA	DENNIS J.	CARDINAL MEDEIROS AVE	JAMES WAY	OASIS, LTD	10/27/2008
ARRUDA		LOPEZ ST	HURLEY ST	ARRUDA SQUARE	9/14/2003
				THEODORA "TEDDY"	
ARVANITES	THEODORA	MASSACHUSETTS AVE	TEMPLE ST	ARVANITES SQUARE	6/5/2004
				CAPTAIN DEIGHTON ASHBY	
				CAMBRIDGE AUXILIARY	
ASHBY	CAPTAIN DEIGHTON	PLEASANT ST	WESTERN AVE	OFFICER	6/9/2007
AUFEURO	MARY F.	CAMBRIDGE ST	SCIARAPPA ST	MARY F AUFIERO SQ.	5/6/2001
				JOHN "DUDDA" AUGUST	
				SQUARE World	
AUGUST	JOHN	THINGVALLA AVE	SULLIVAN RD	War II Veteran	
				JAMES J BABCOCK	
ВАВСОСК	JAMES R.	WATER DEPARTMENT		ADMINISTRATION AREA	6/6/2004
BALDASSARO	EDWARD	HAMPSHIRE ST	NORFOLK ST	A.C.I.I.IIIIIIIIIIIIIIIIIIIIIIIIIIIIIII	0,0,2001
BANDAR	RAYMOND	PORTER RD	MASSACHUSETTS AVE	RAYMOND B. BANDAR SQ	9/17/2000
DANDAN	INSTITUTE	TORTERNO	INAUGACITOULI IU AVE	WALTER F. BARKER SQ	3/ 1// 2000
BARVER	WALTER	IEEEEDSON ST	HADDING ST	_	9/17/2007
BARKER	WALTER	JEFFERSON ST	HARDING ST	WORLD WAR II VETERAN	7/1//2007

The End